

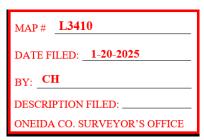


## Surveyors Certificate


I hereby certify that I have surveyed the property shown hereon; that this map represents an accurate survey of said property to the best of my knowledge and belief; and that I have complied with the applicable requirements of the Wisconsin Administrative Code Section A-E 7.

## Notes:

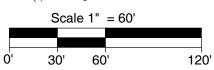
- Any legal descriptions pertaining to this survey have been provided on separate sheets.
- This survey was done without the benefit of a title commitment, there may or may not be easements of record that benefit or burden the subject property.
- 3. Lot 22 has a 1/23 interest in Imperial Drive, the private road shown hereon.
- 4. Fieldwork was completed on March 27, 2024.



Oneida County Grid Bearings: Referenced to the south line of Lot 22 as bearing S89°47'19"E



- 1" x 18" iron pipe set weighing 1.13lbs/ft.
- $\otimes$  1" dia. iron pipe found
- 1-1/4" dia. iron pipe found
- € 2-1/2" dia. iron pipe found
- ( ) Bearing or distance of record



CLIENT:
Michael W. Dicker
&
Barbara A. Dicker

JOB #: 2024065

DRAWN BY: LWV

DATE: 12/19/2024

SHEET 2 OF 2

Lot 22
Imperial Forest Subdivision
Being part of Government Lot 2
Section 13, T 39 N, R 8 E,
Town of Newbold,
Oneida County, Wisconsin



Arbor Vitae, WI 54568 Phone 715.356.9485

Eagle River, WI 54521 Phone 715.479.2570

mainesandassociates.com