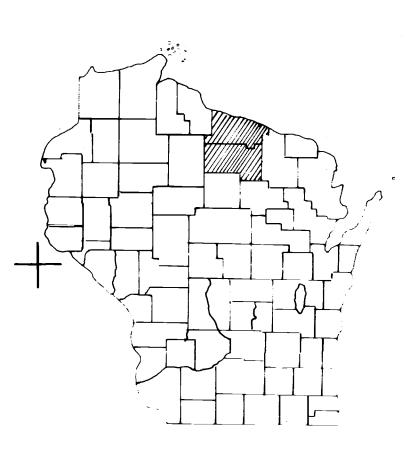
Index of Sheets

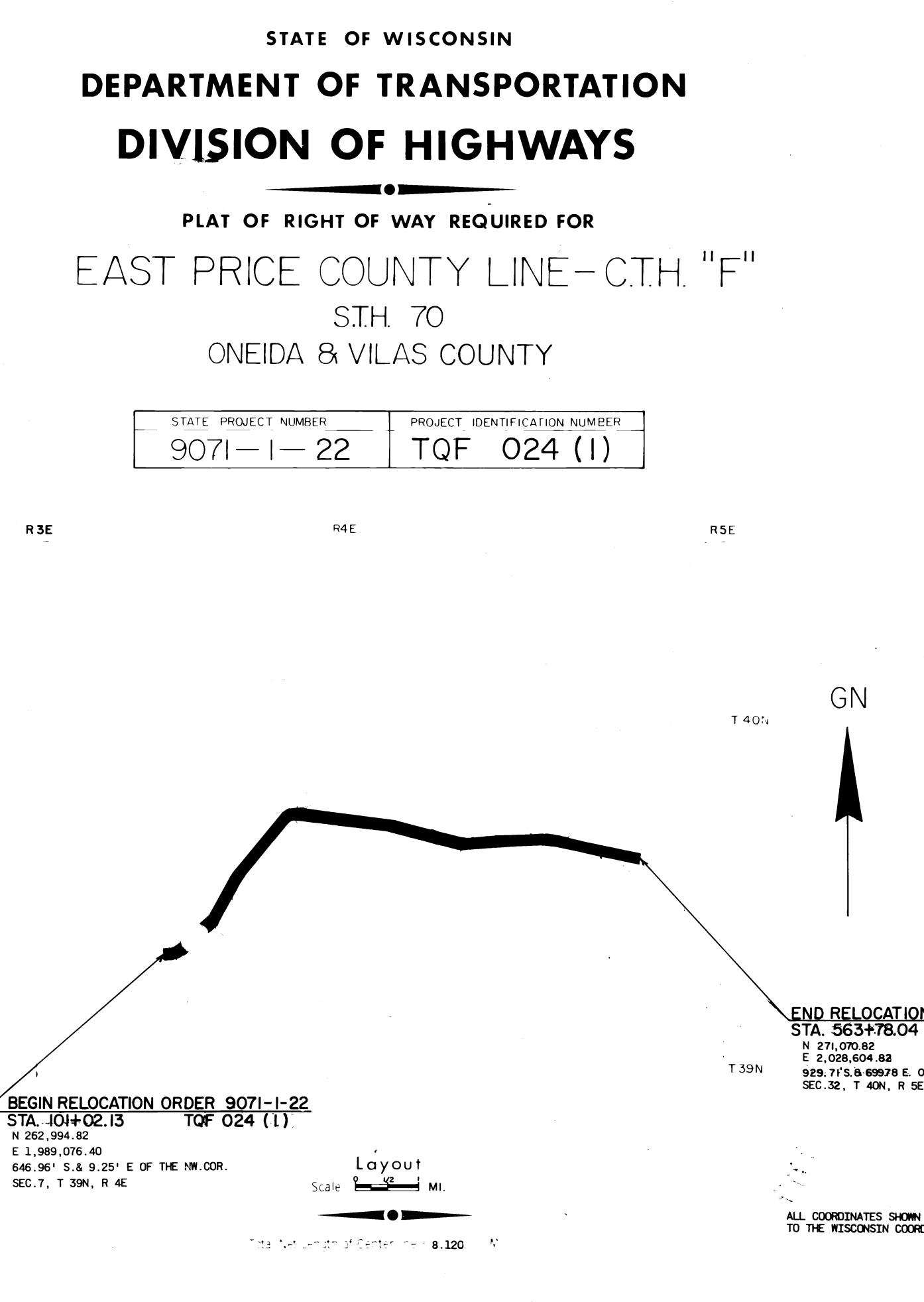
Sheet No. 4 0 Title Sheet Layout Showing Property Boundaries & Acreages & INDEX OF PARCELS No. 4.1 No. 4.2 - 4.20 Plan & Parcel Sheets



CONVENTIONAL SIGNS AND ABBREVIATIONS							
AC.	ACRES	N.W.	NORTHWEST				
ET.AL.	AND OTHERS	P.	PAGE				
Δ	CENTRAL ANGLE OR DELTA	Ρ	POINT OF CURVATURE				
CO.	COMPANY	P.I.	POINT OF INTERSECTION				
COR.	CORNER	P.T.	POINT OF TANGENCY				
D.	DEGREE OF CURVE	P.L.	PROPERTY LINE				
Ε.	EXTERNAL DISTANCE	R.	RADIUS				
G.	GARAGE	S	SHED				
GOV'T.	GOVERNMENT	S.E.	SOUTH EAST				
Н.	HOUSE	S.₩.	SOUTH WEST				
INC.	INCORPORATED	S.T.H.	STATE TRUNK HIGHWAY				
I	INTERSECTION ANGLE	STA.	STATION				
I.P.	IRON PIPE	Т.	TANGENT LENGTH OF CURVE				
L.	LENGTH OF CURVE	U.S.C.&					
L.H.E.	LIMITED HIGHWAY EASEMENT	G.S.	UNITED STATES COAST & GEODETIC SURVEY				
N.E.	NORTHEAST	U.S.F.S.	UNITED STATES FOREST SERVICE				
С. В. L.C.	CATCH BASIN LONG CORD	۷.	VOLUME				

STA. 101+02.13 N 262,994.82 E 1,989,076.40 SEC.7, T 39N, R 4E

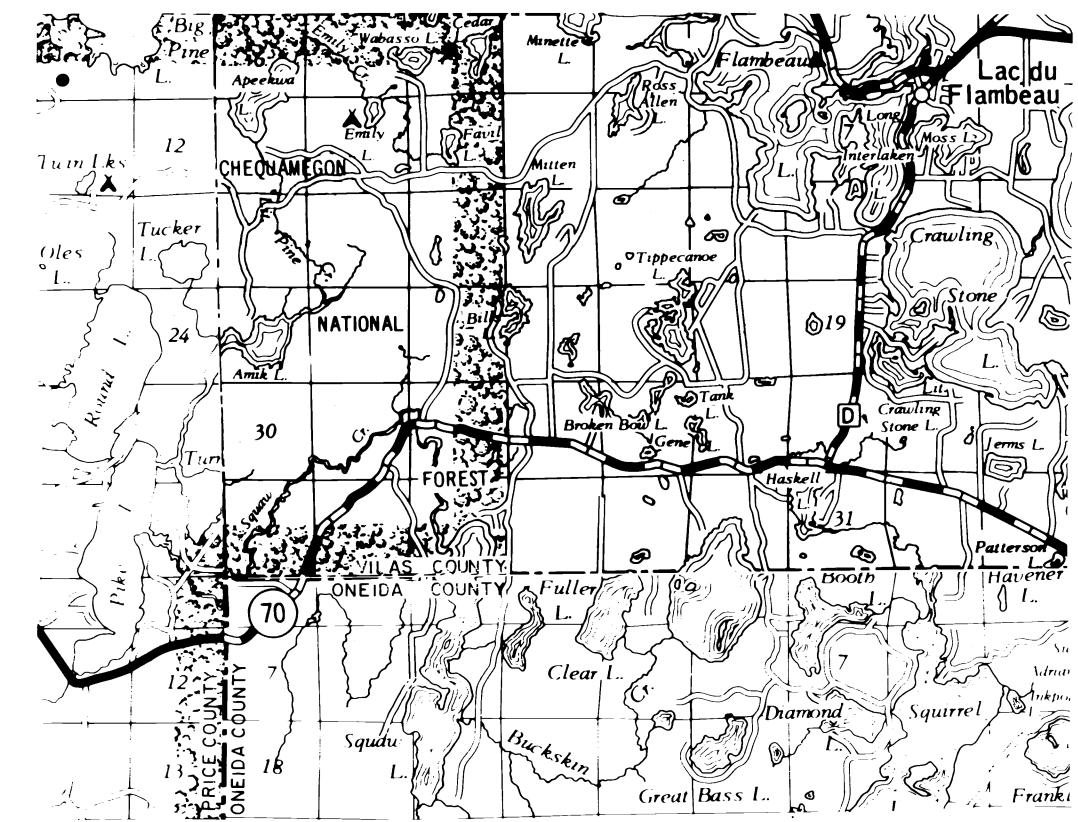
R 3E



Number Sheer __**:**__ 4.0 21 · · · · · - <u>-</u> -HERE'MAN - A TRANK A REAT INC. C∆⊺E END RELOCATION ORDER 9071-1-22 E. . N F. HERHWAYS TQF 024(1) 8-20-76 10-15-76 8-10-77 NC 929.71'S.8.69978 E. OF THE N 1/4 COR. SEC.32, T 40N, R 5E 11-8-77 NC istrict Engineer 6-**4-79** NC 8-9-79 NC Recommended for Approval CHIEF OF FACILITIES DEVELOPMENT Approved Director, Bureau of REAL ESTATE ALL COORDINATES SHOWN ON THIS PLAN ARE REFERENCED TO THE WISCONSIN COORDINATE SYSTEM, NORTH ZONE Reak work of teachers # 3 FEDERAL H HWAT AEMIN STRATION BUREAU FRANKL ROADS x x x Approved the the test of te

.

6



and?

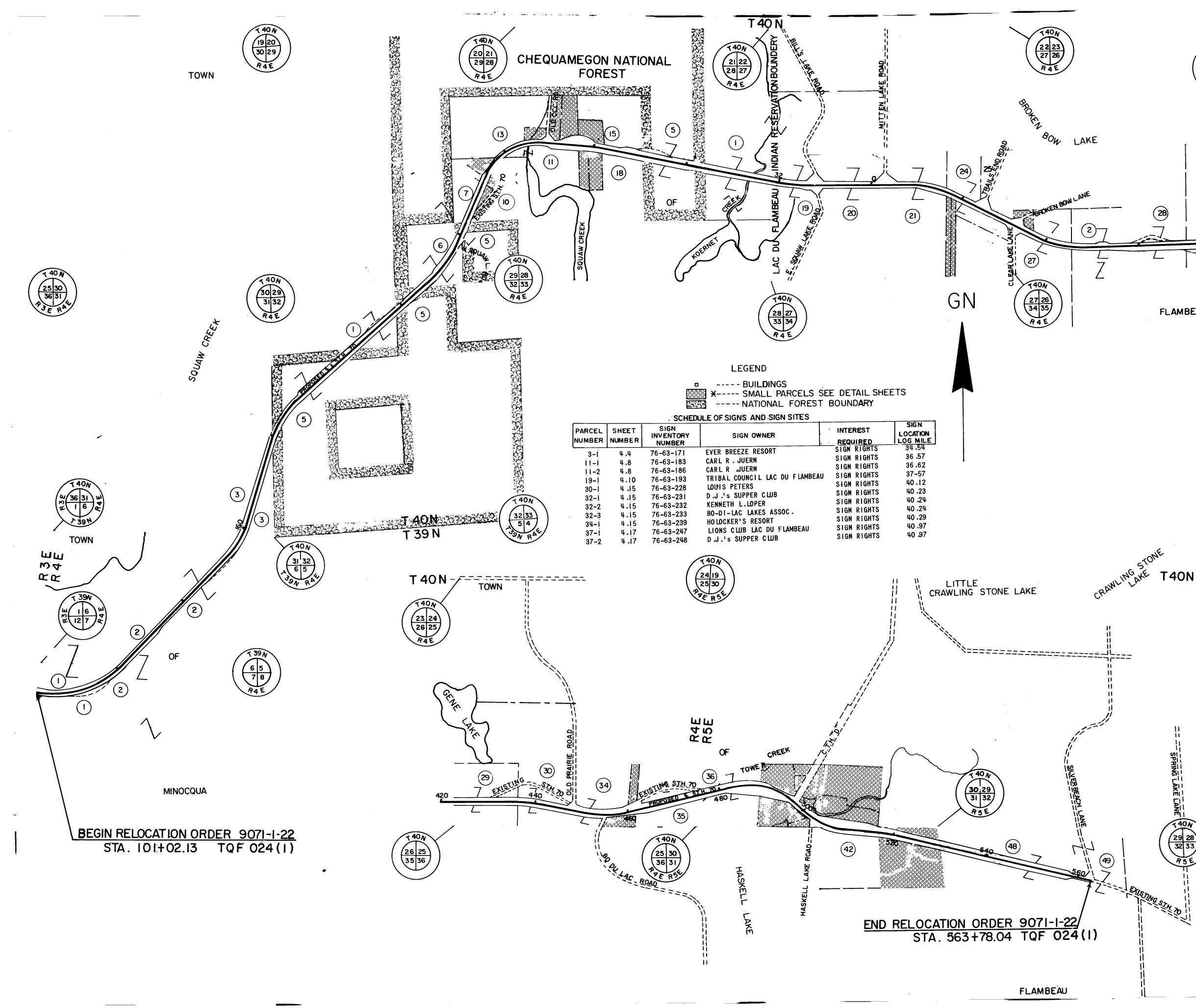
()les

.

۰. and the state • -

-

· – .



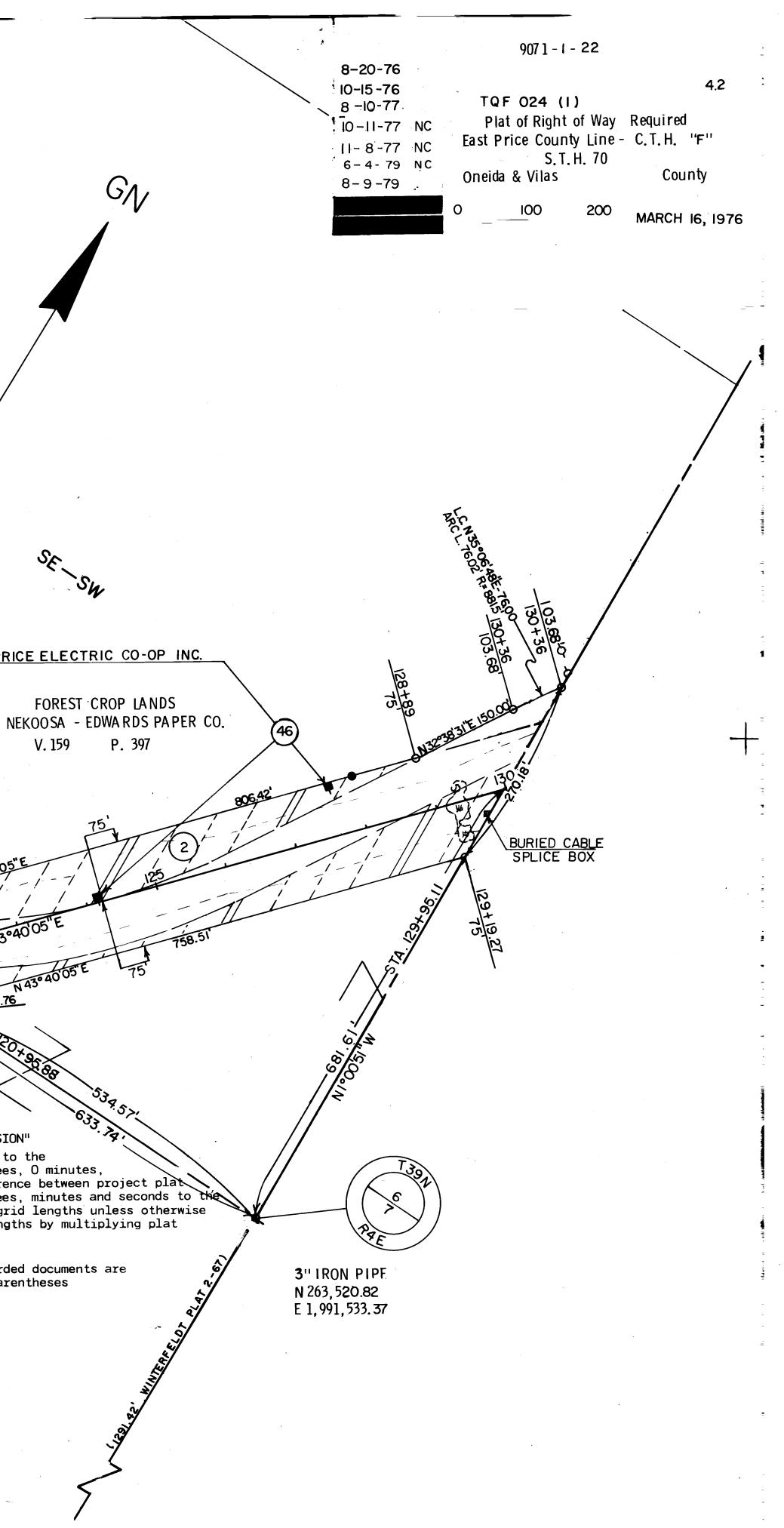
-*1

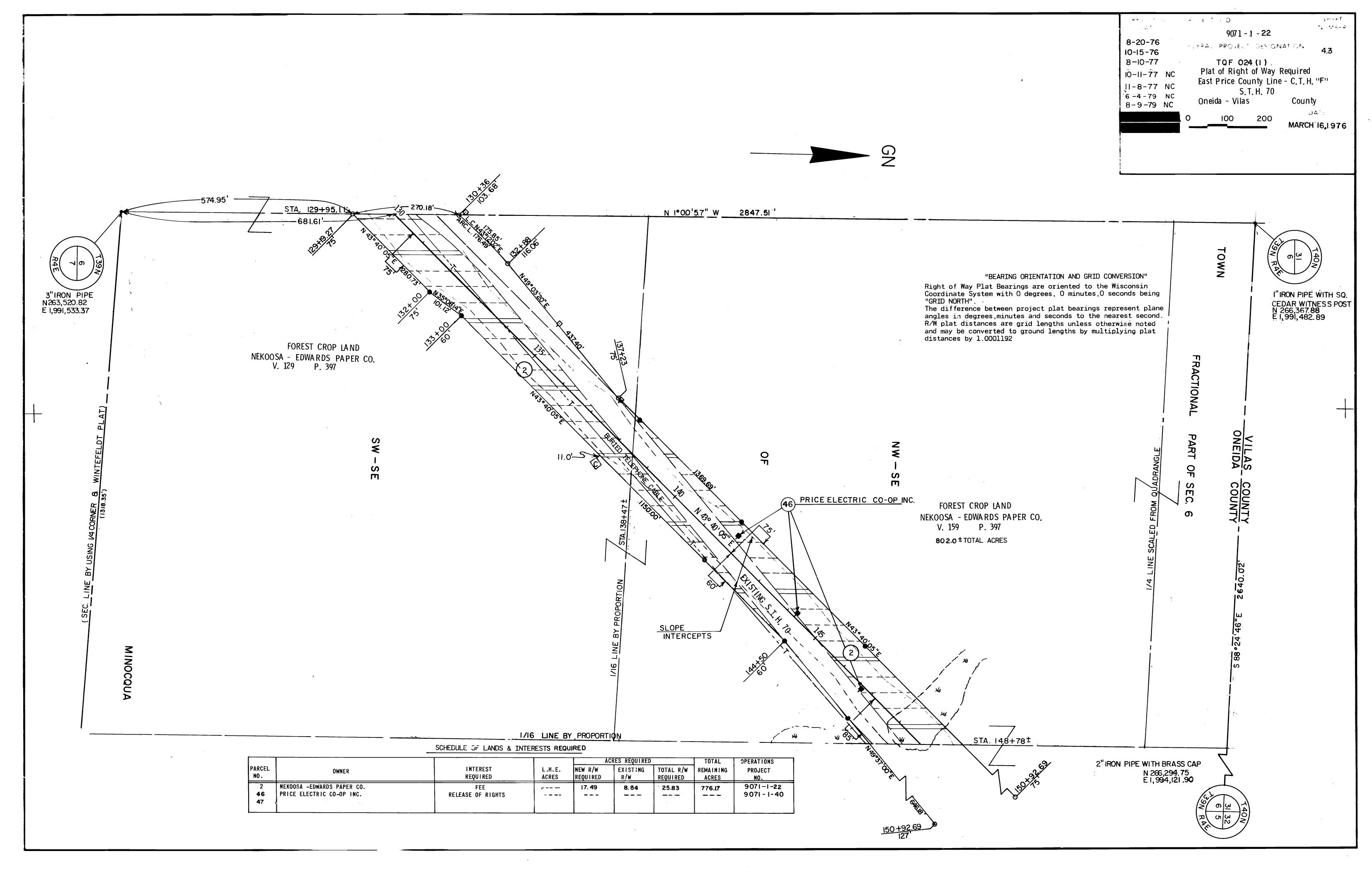
/		9071-1-7	22	-
140 <i>A</i> 2324 2625 <i>R</i> 4 E	8-20-76 10-15-76 8 -10-77 10-11-77 11-8-77 6 - 4 - 79 NC 8-9-79	TQF O24(I) PLAT OF RIGHT OF EAST PRICE COUNTY I S.T.H.7 ONEIDA -VILAS	LINE C.T.H. "F"	
CENE ATE		NOT TO SCALE	MARCH 16,1976	
FLAMBEAU FLAMBEAU			·	-

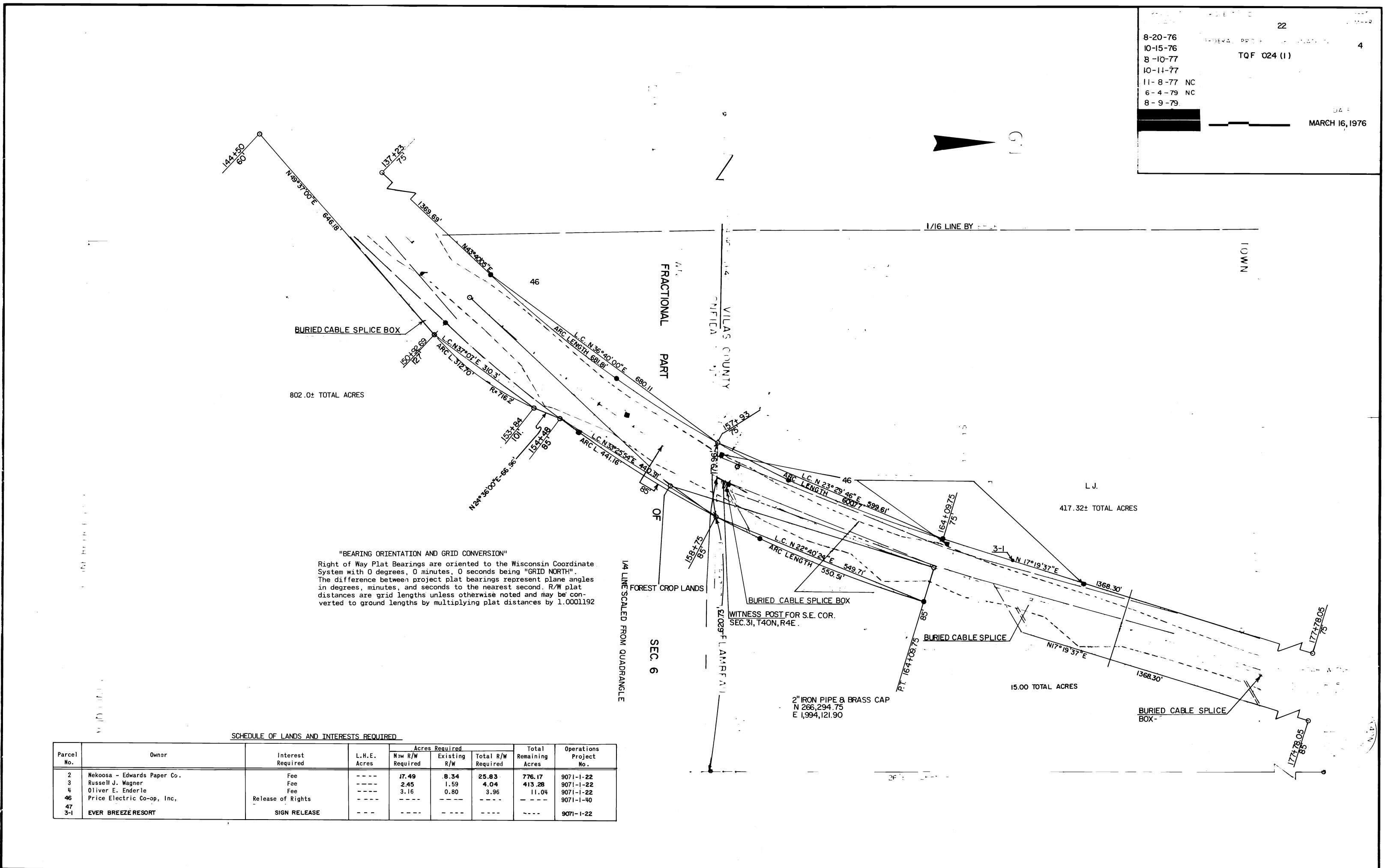
	PARCEL	TOTAL	SHEET		-
	NO.	ACRES	NO	OWNER	
		417.17±	4.2-4.6-4.10	PATTERSON BROTHERS INC.	
	I	417.17± 802.00±	4.2-4.3-4.4-4.13-4.14		-
	2	417.32±	4.4-4.5	RUSSELL J. WAGNER	
	3 4	15.00	4.4	OLIVER E.ENDERLE	
	4 5	887.30±	4.5-4.6-4.7-4.9	UNITED STATES OF AMERICA	
	5 6	32.70	4.7	CARL R.LUTZ	5
	7	12.59	4.8	EDWIN W. HUNTER JR. TRUSTEE	7
	* 8	1.58	4.8	WALTER H. GASSER	
	× 0 ¥ 9	2.83	4.8	WESLEY R. SAENGER	1
		20.00	4.8	WALTER F.TROST	-
		46.50	4.8	JEAN YUSWAK WAGNER ET. AL.	-
	Î2	39.00	4.8	ROBERT L.PATTERSON	-
	Î3	9.40	4.8	NORBERT S.KLOCEK	
	X 14	4.08	4.8	ALLEN J. PUDLEINER	:
	15	21. 6 6	4.9	RAYMOND SMALLISH JR.	-
	X 16	3.88	4.9	EDWIN PRUEFER	
	X 17	5.02	4.9	GLEN W. PARSONS	
	Ī8	42.50	4.9	DANIËL J. SCHMID	-
	Ī9	80.00	4.10	ME-TA-MA-NI-NI-(DICK MARTIN SR.)	
•	20	80.00	4. <u>[</u>]	SI-NI-KI-GUN-(JOHN MARTIN)	-
	21	80.00	4.[]	O-GI-MA-WA-BI-GE-KWE	-
	× 22	2.11	4.12	PEARL R. (LUTZ)MORETT	
10N	× 23	3.88	4.12	CHARLES ANDREA ET.AL.	•
	24	21.19	4.12	HELEN R. KRUEGER	-
	25	24.00	4.12	GEORGE T. STAAB ESTATE	
	× 26	20.84±	4.12	ERNEST R. BOWMAN ET.AL.	
	27	31.00	4.12	ERNEST R.BOWMAN ET.AL.	
	28	74.00	4.13	NA-GWEN-I-BI-(JAMES SCOTT SR.)	
	29	40.00	4.14	0-G!-MA-KI-GI-DO-KWE WE-MI-TI-GO-SHE-KWE-E-KWE-WISH-KUNG	
	30	89.50	4.15		
	_			(IDA JOHNSON MITCHELL)	=
	× 31	2. 4 0	4.15	ROBERT W.WEBER	Ē
	32	3.24	4.15	EDWIN E. WEBER Richard Simnick	
	× 33	0.90	4.15	LAWRENCE PAUL	-
	34	22.70	4.15-4.17	HUNTER REALTY	
	35	17.79	4.16	BI-DA-SI-NO-KWE-(JACKSON)	
	36	40.00	4.16	JERRY P.MEYER	=
	* 37	3.97	4.17	RICHARD J.SCHAEFER	-
	* 38	6.02	4.17	WILLIAM F.YESCHEK	1
11	* 39	1.36	4.17	DOOLITTLE-BARDEN INC.	1
11	X 40	3.06	4.17 4.17	UNITED STATES OF AMERICA TRUSTEE FOR	
	× 41	3.21	4.17	(RICHARD G.SOSSEUR)	
21			4.18	NI-BI-NI-GI-JIG-COBE	-
	42 X 112	40.00 '9.40	4.18	WERNER K.SCHMIDT	
	* 43	6.61	4.18	ALLEN R.HODELL	
	× 44 ×45	4. 37	4.18	JOHN R. KLEIN	
	+5 46	4. 51	4.2 to 4.10	PRICE ELECTRIC CO-OP INC.	-
	40				1
P	47				1
	+/				-
140N					
29 28	48	80.00	4.19	UNITED STATES OF AMERICA TRUSTEE FOR MEDE	WE GE JIG
32 33	49	40.00	4.20	WA-GA-GL-WASH	_
$\int \int \int$	× 50	18.29	4.8 8 4.9	GLORIA A. GRAHL	
RSE		8.21	4.9	DANIEL L. MANTEUFEL	
Π	× 51	6.21 1.44	4.15	KENNETH L. LOPER	-
11	¥ 52	0.48	4.17	THOMAS J. PINGEL	-
i l	¥ 53		4.12	MARGARET M. SMITH	
i l	54	3.68	4.18	WILLIAM S. CAMERON	
	55	56.09	4.17, 4.19, 4.20	WISCONSIN PUBLIC SERVICE CORP.	
	56		J.11, T.14, T.64		
	57		4.17	WILLIAM F. YESCHEK & PAUL ECKARDT	
	57		4.11,4.12,4.13,4.14,4.15	WISCONSIN PUBLIC SERVICE CORP.	
	20		····· ···· ···· ···· ···· ···· ····		-
				· · ·	

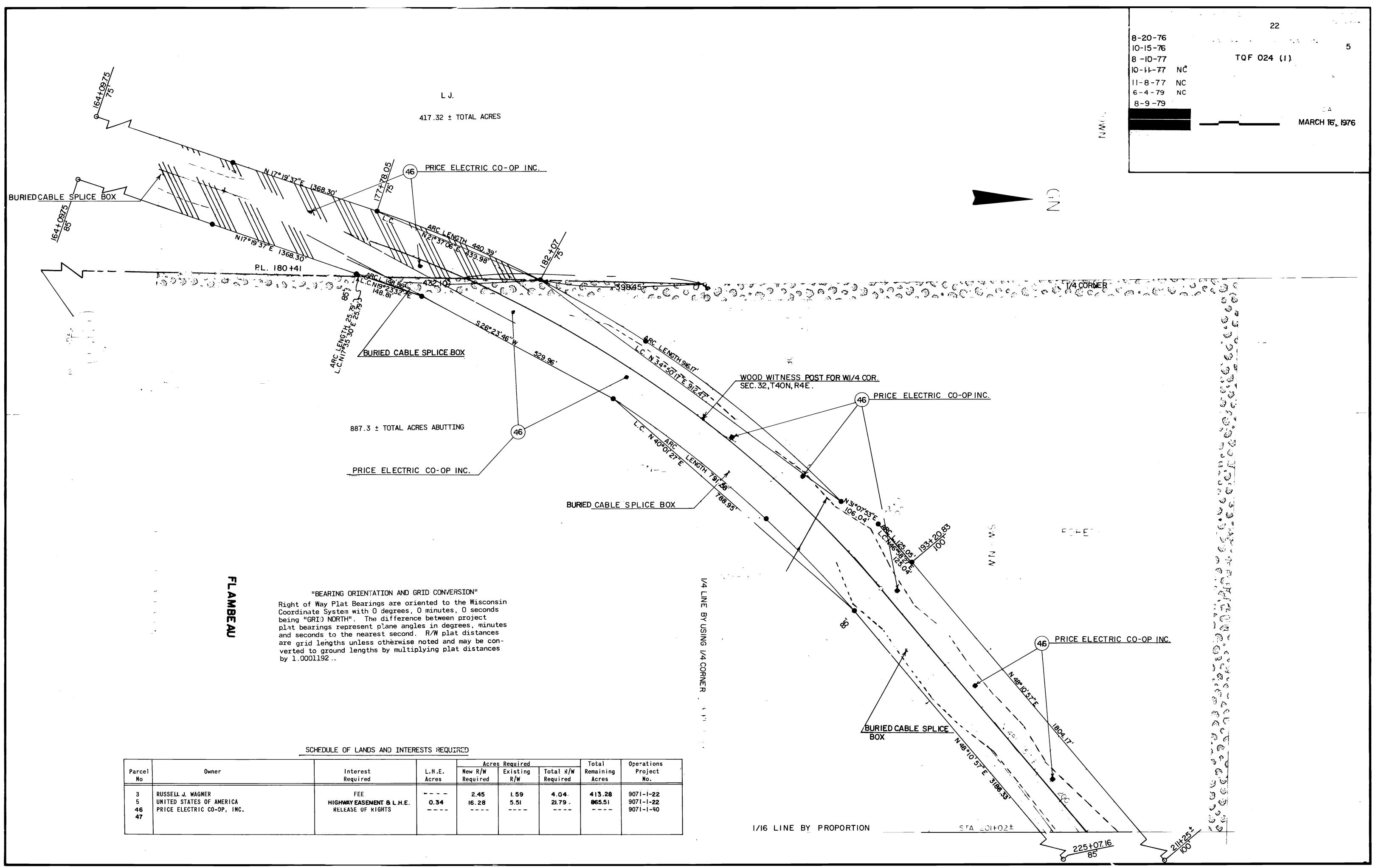
TOWN SW_SW 8" CONCRETE POST WITH 2000 BRASS CAP & 3''x 3'' WOOD WITNESS POST N 263,641.77 E 1,989,067.15 SE CURVE 1 P.I. 112+44,73 N 262,824,69 PRICE ELECTRIC CO-OP INC. E 1,990,206.26 125° 06' 19" 20 L.C. N71º 55'51" E 54° 53'41 3° 00' 10845275 10/×102 991.98' 5.67.01.32" V. 159 T.C. SOF COTTS E COC 1829.83' 242.25' 1909.86' BURIED CABLE SPLICE ROX 5769.18' STATES CALL STATES VOI PETRA 46 PRICE ELECTRIC CO-OP INC. BEGIN RELOCATION ORDER 9071-1-22,TQF 024 (1) STA. 101+02.13 ENGT EXISTING S.T.H. 70 SPLICE BOX NW -.C. N 77º 10'47"E 321.40 00 NW 121+60.76 .110 ARC L. 328.90 1" IRON PIPE WITH BRASS CAP 8/2 N 261,019.00 .C.N56 35'30"E / 887.83' E 1,989,104.65 FOREST CROP LANDS R.= 440.70' 139.2' N 55°47'48" PATTERSON BROTHERS INC. ARC. L. 895.4 V.238 P.449 110+92,70 $\overline{\mathbf{N}}$ 417.17 TOTAL ACRES 12+22 SLOPE INTERCEPTS "BEARING ORIENTATION AND GRID CONVERSION" Right of Way Plat Bearings are oriented to the Wisconsin Coordinate System with O degrees, O minutes, O seconds being "GRID NORTH". The difference between project plat bearings represent plane angles in degrees, minutes and seconds to the nearest second. R/W plat distances are grid lengths unless otherwise noted and may be converted to ground lengths by multiplying plat FOREST CROP LANDS <u>CURVE 1</u> 1 112+44.73 distances by 1.0001192 NEKOOSA - EDWARDS PAPER CO. 1/16 V. 151 P. 586 S LINE BY PROPORTION NOTE: Bearings and dimensions from recorded documents are 802.0 + TOTAL ACRES identified by being enclosed in parentheses Nn SCHEDULE OF LANDS & INTERESTS REQUIRED Acres Required Total Operations MINOCQUA maining Project Acres No. 01.17-9071-1-22 907 | - | - 22 76.17 9071-1-40

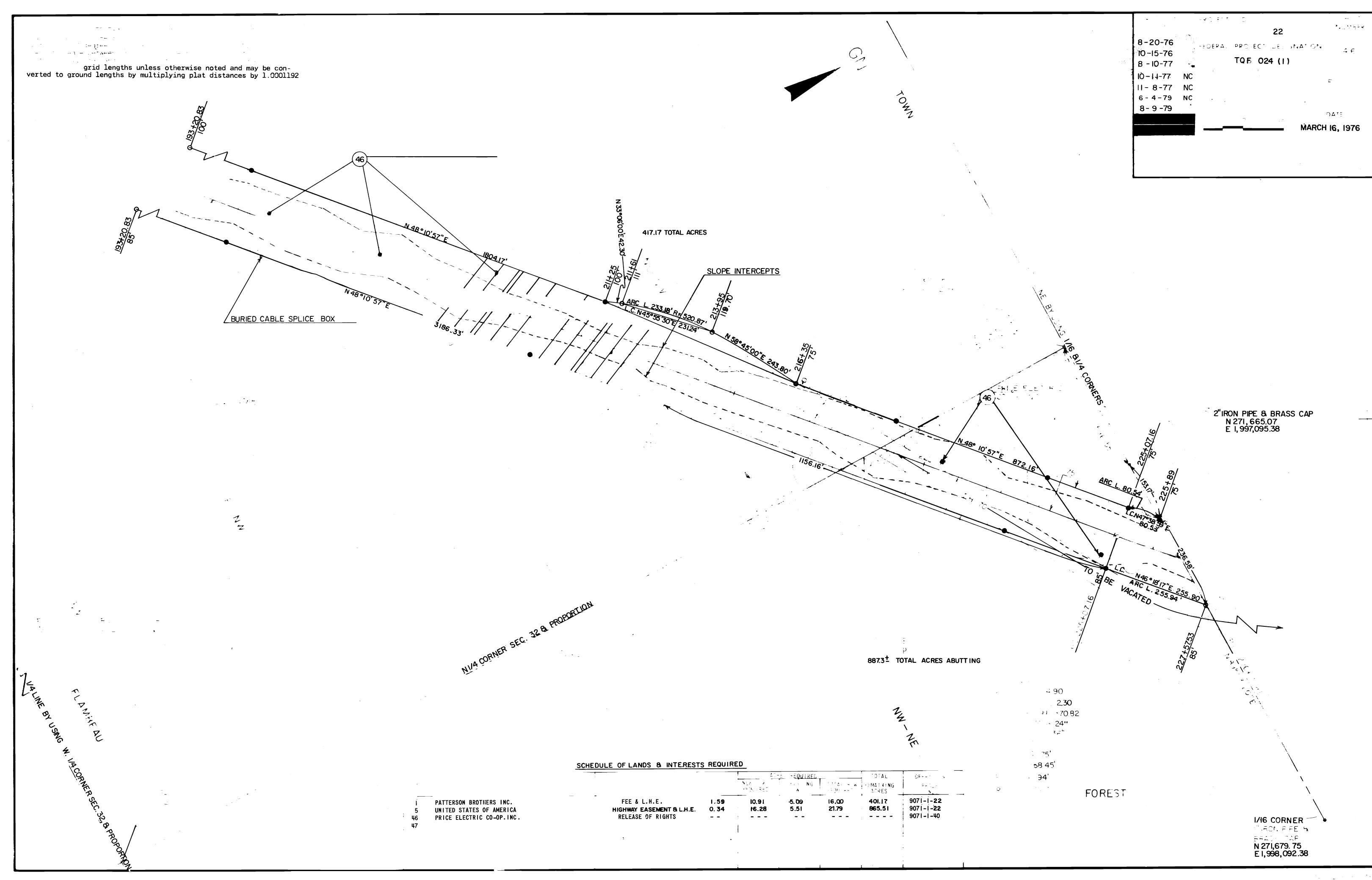
				<u>AC</u>	<u>res kequir</u>	ea	ι ιστ
Parcel	Owner	Interest	L.H.E.	New R/W	Existing	Total R/W	Rema
No.		Required	Acres	Required	R/W	Required	Ac
 2 46 47	Patterson Brothers Inc. Nekoosa-Edwards Paper Cc. Price Electric Co-op Inc.	FEE & L.H.E. Fee Release of Rights	I. 59 	10.91 17,49 	5.09 8.34 	16.00 25.83 	4 01 7 76
				• · · · · · · · · · · · · · · · · · · ·			L

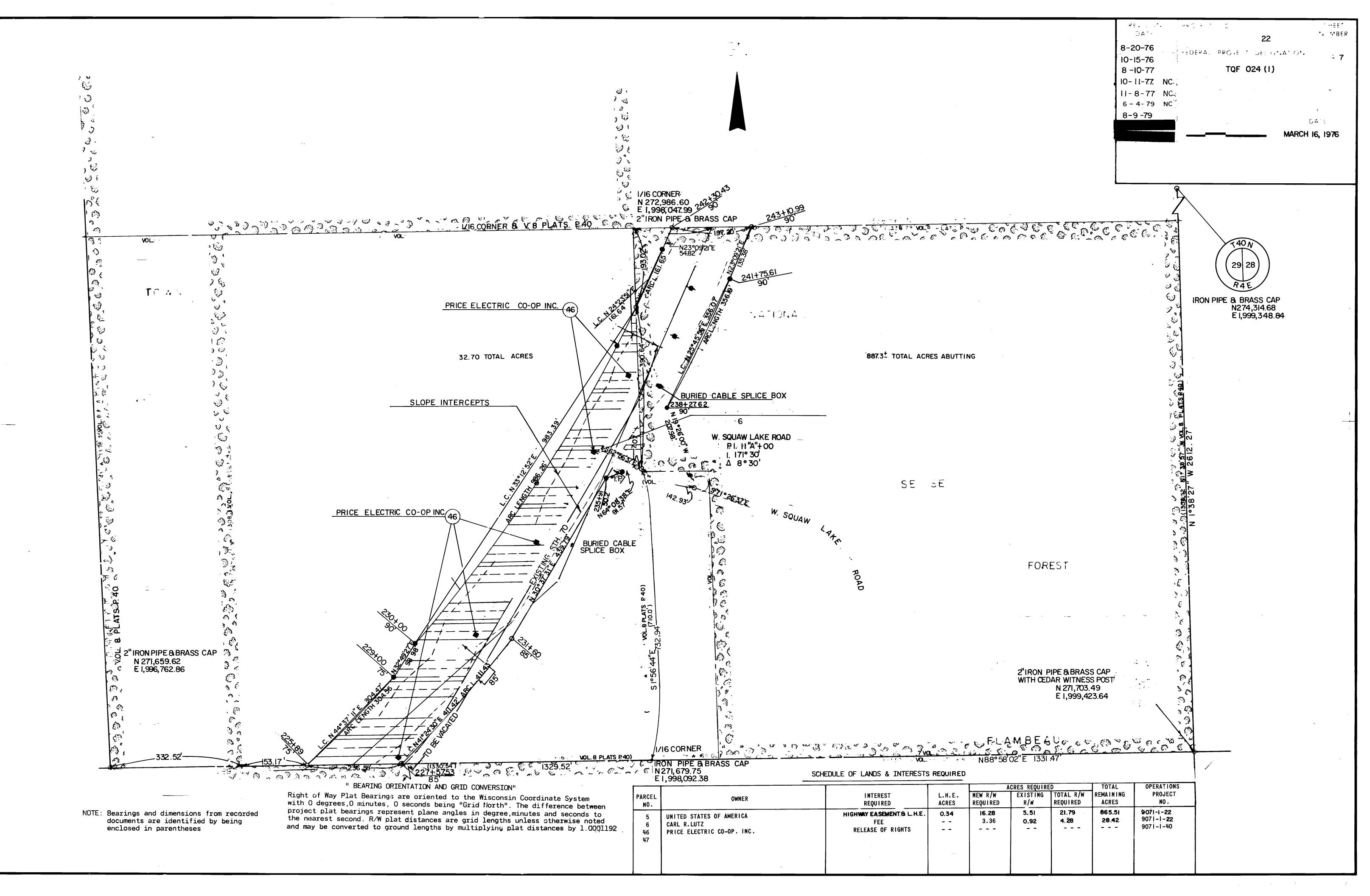


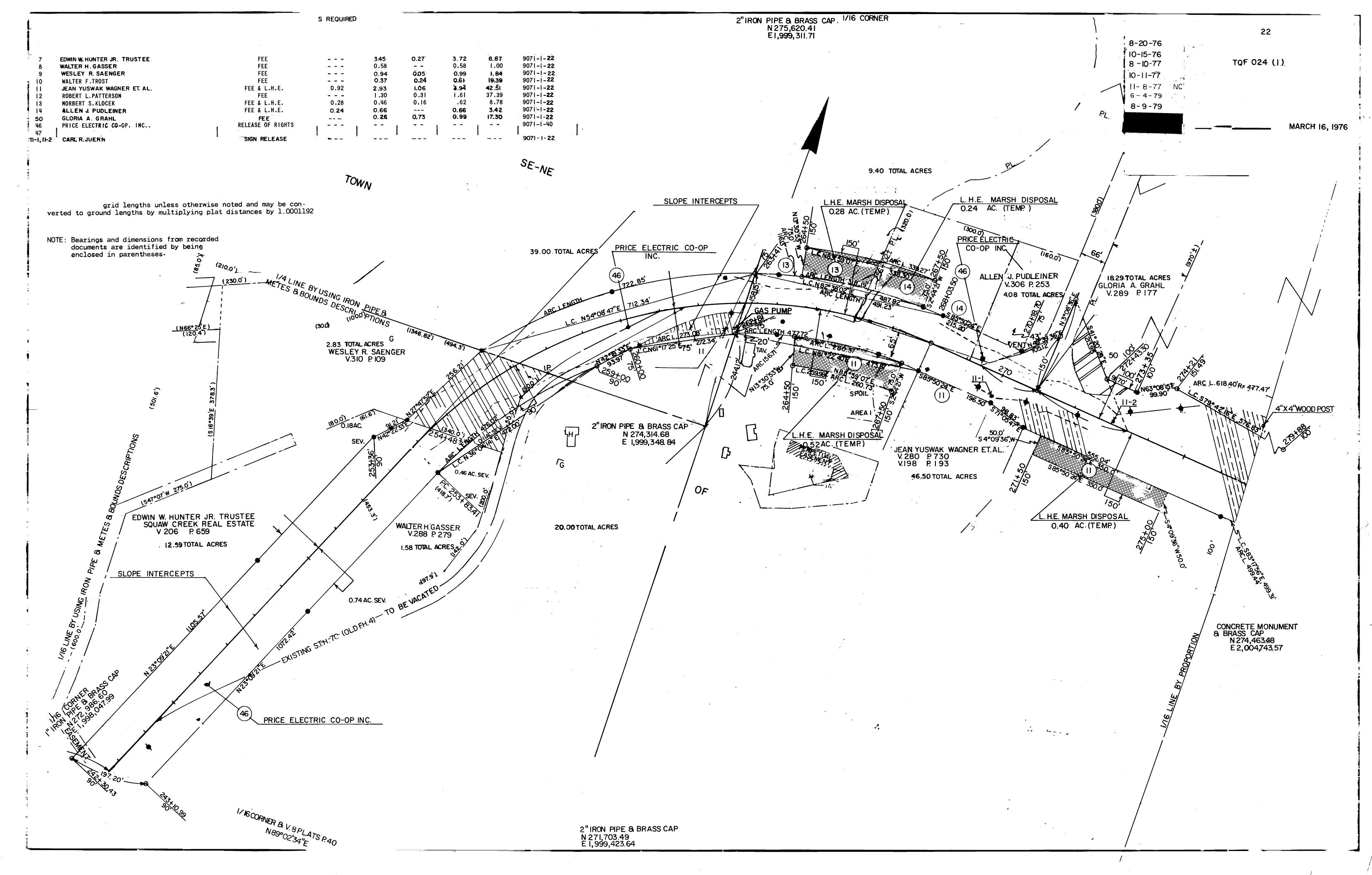


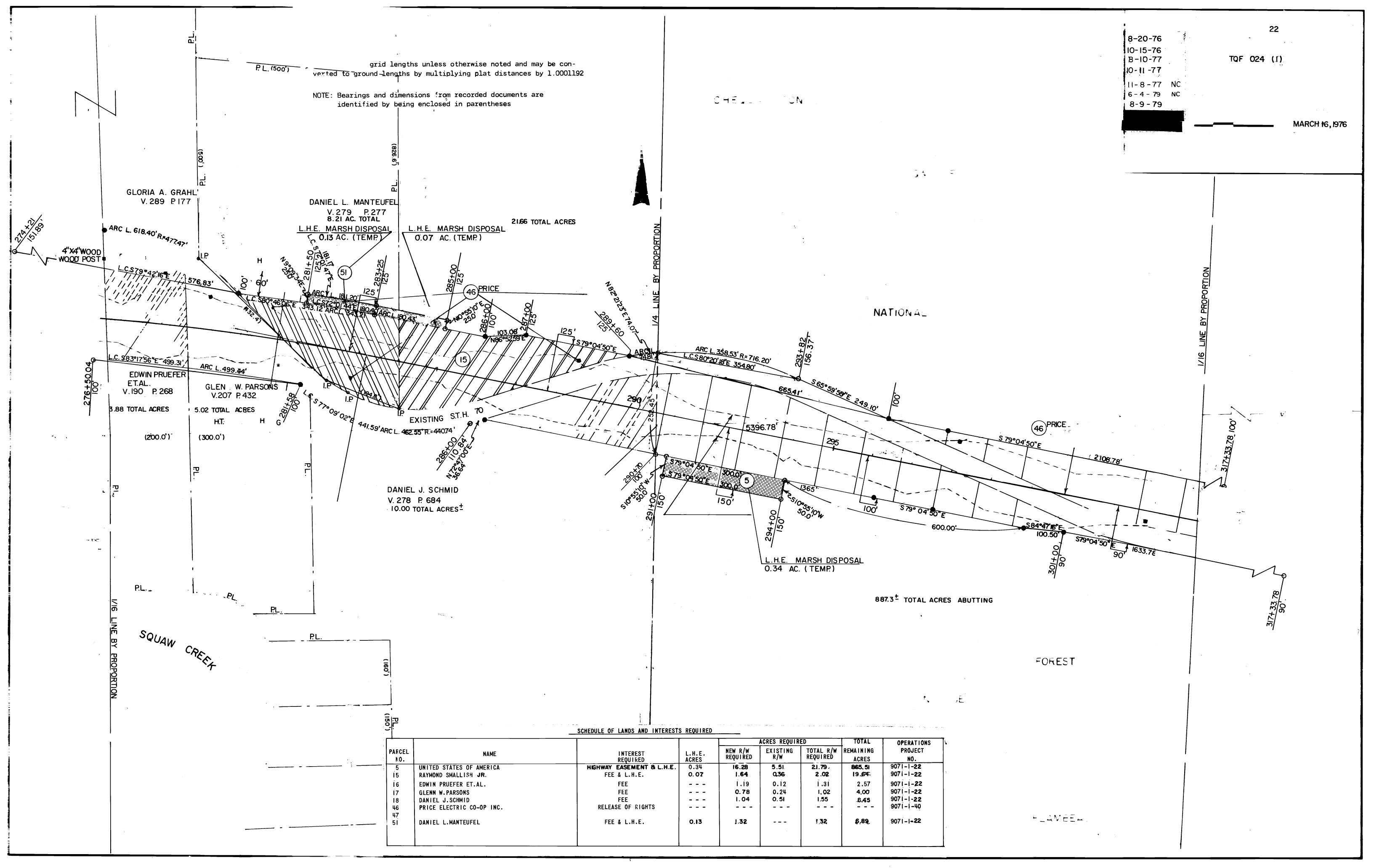




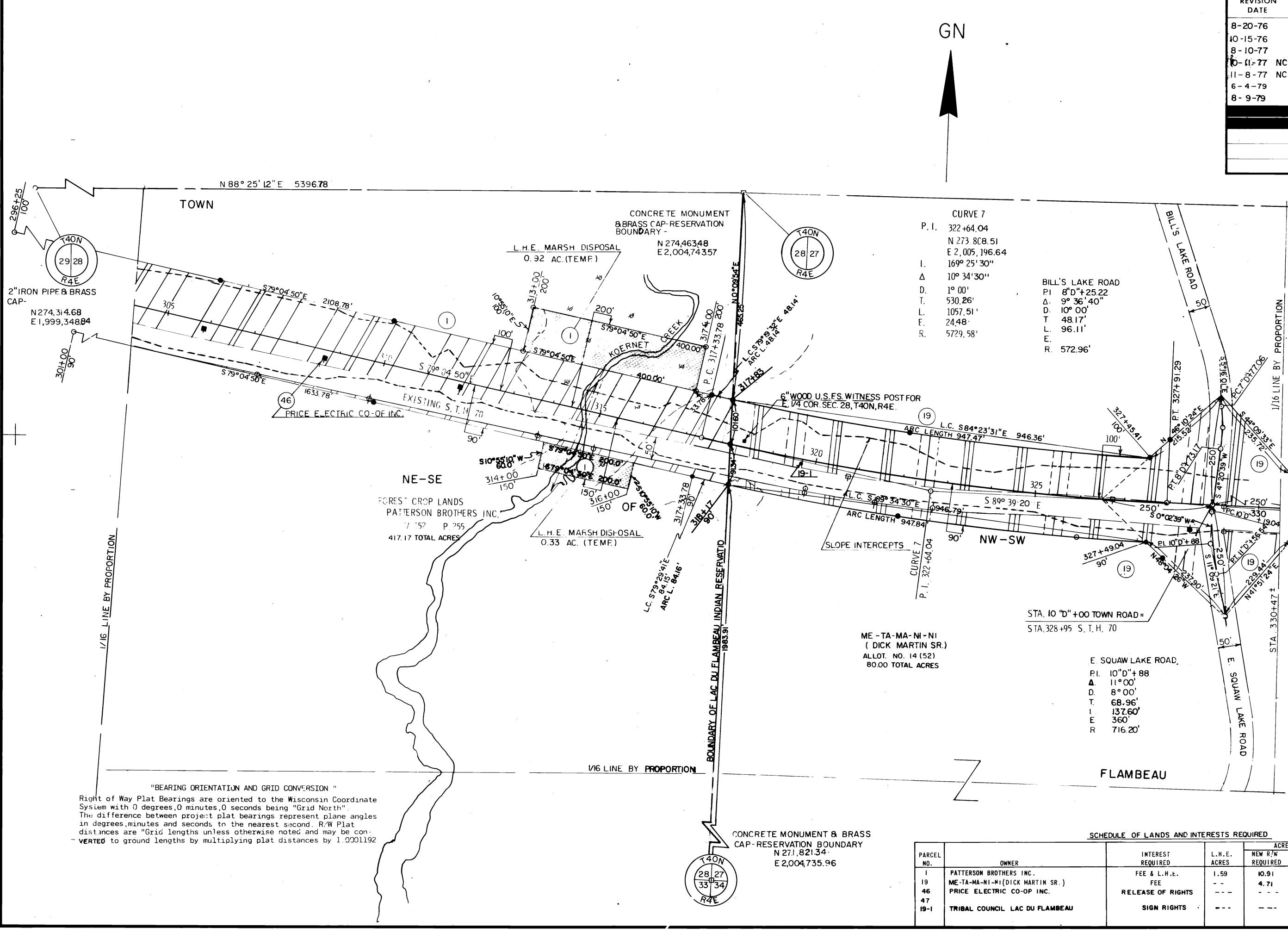


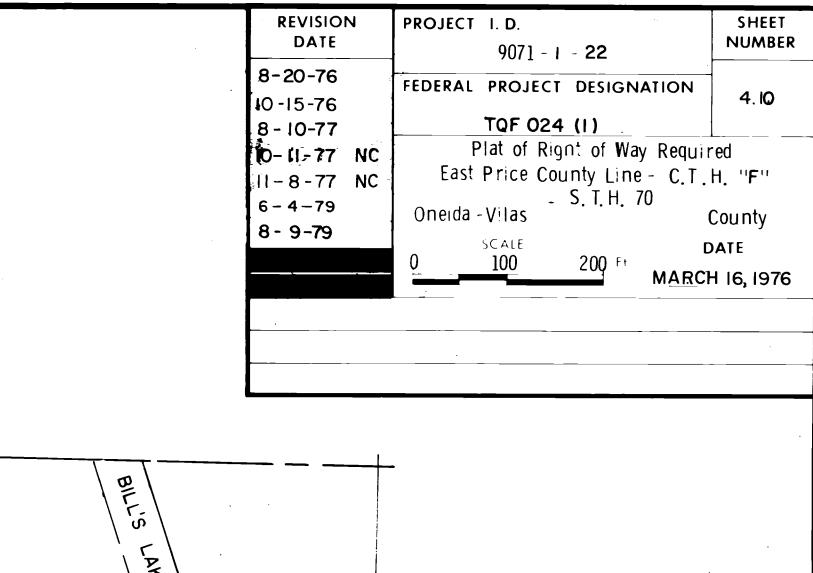




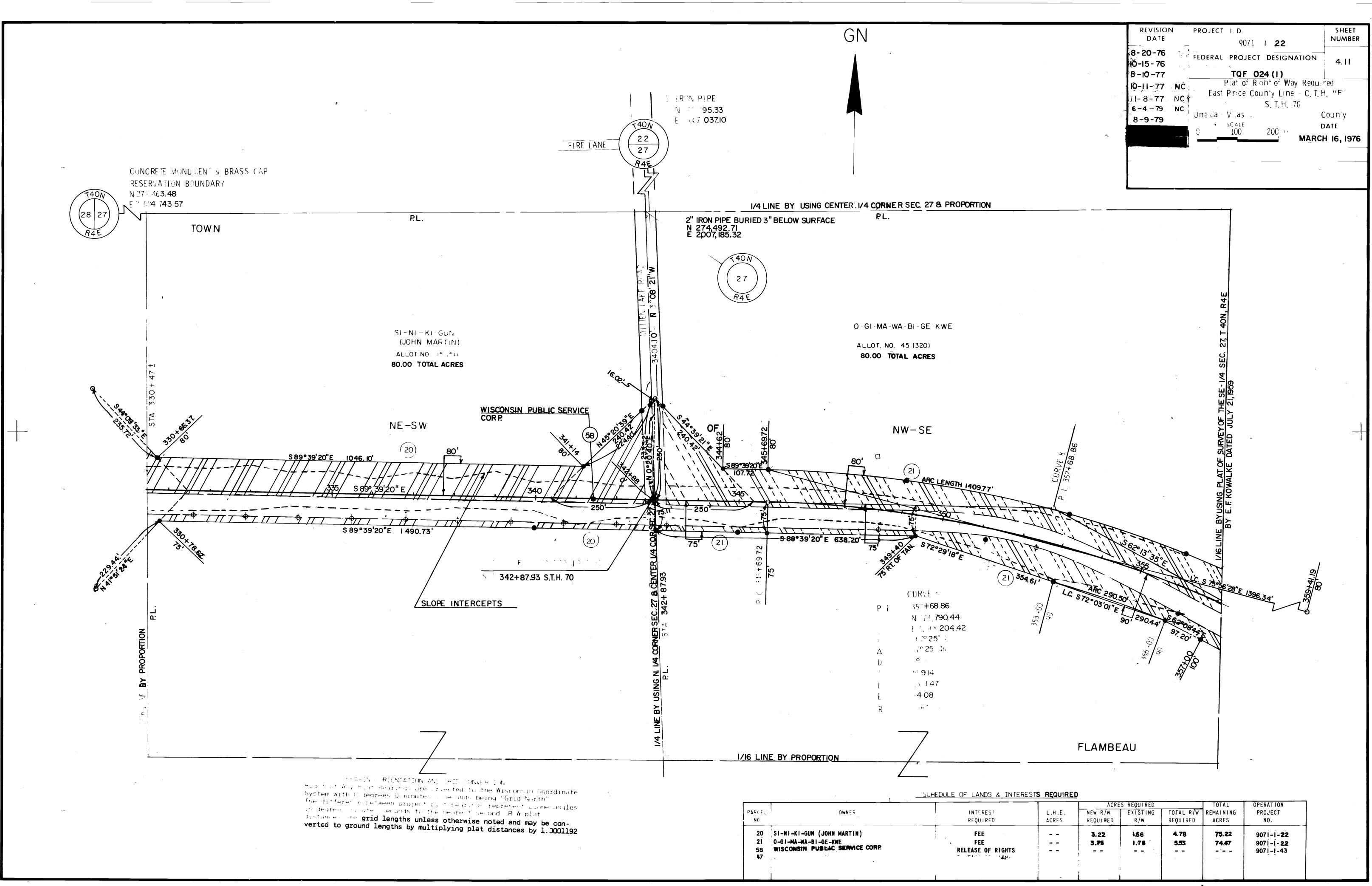


.

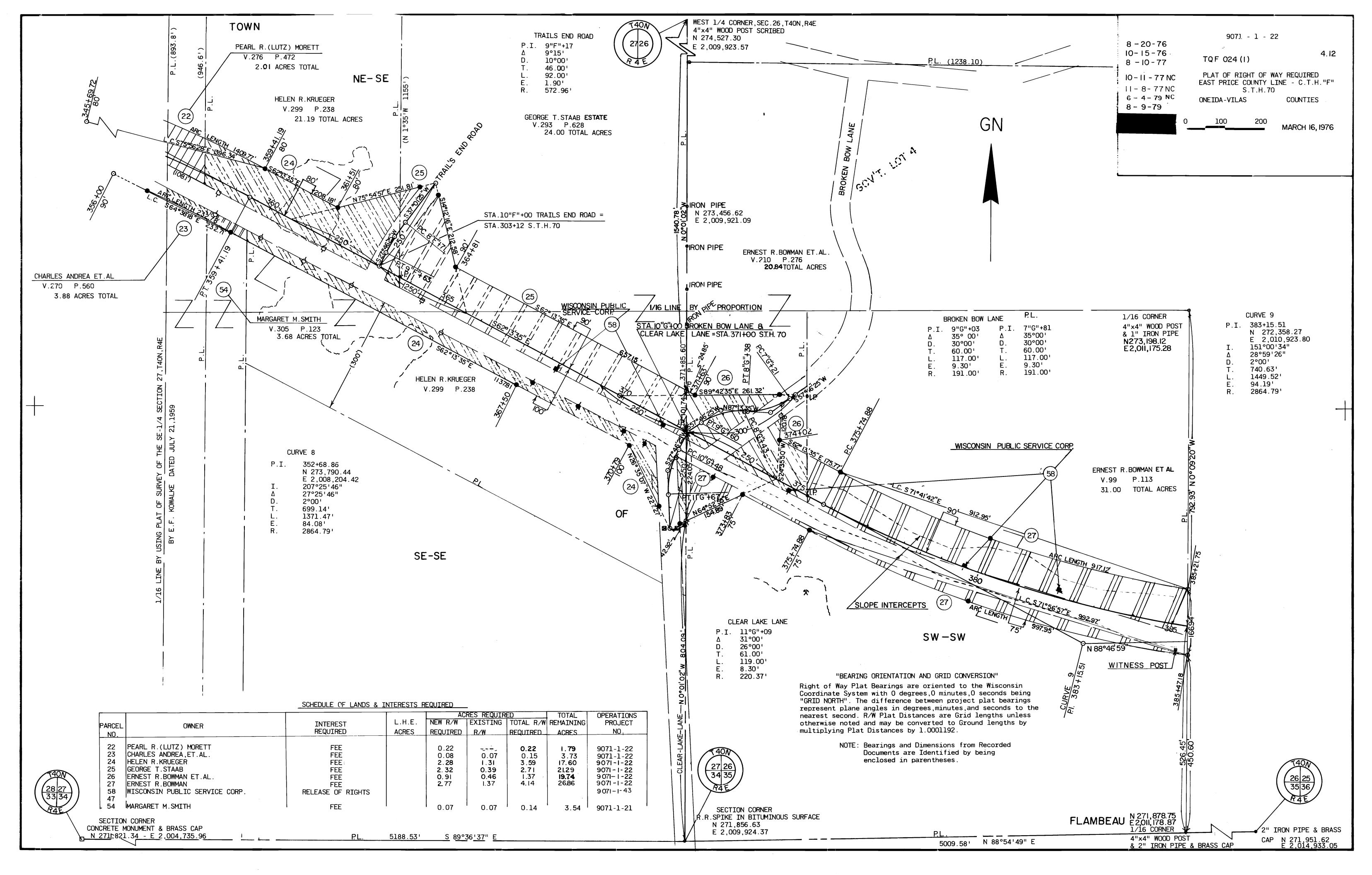


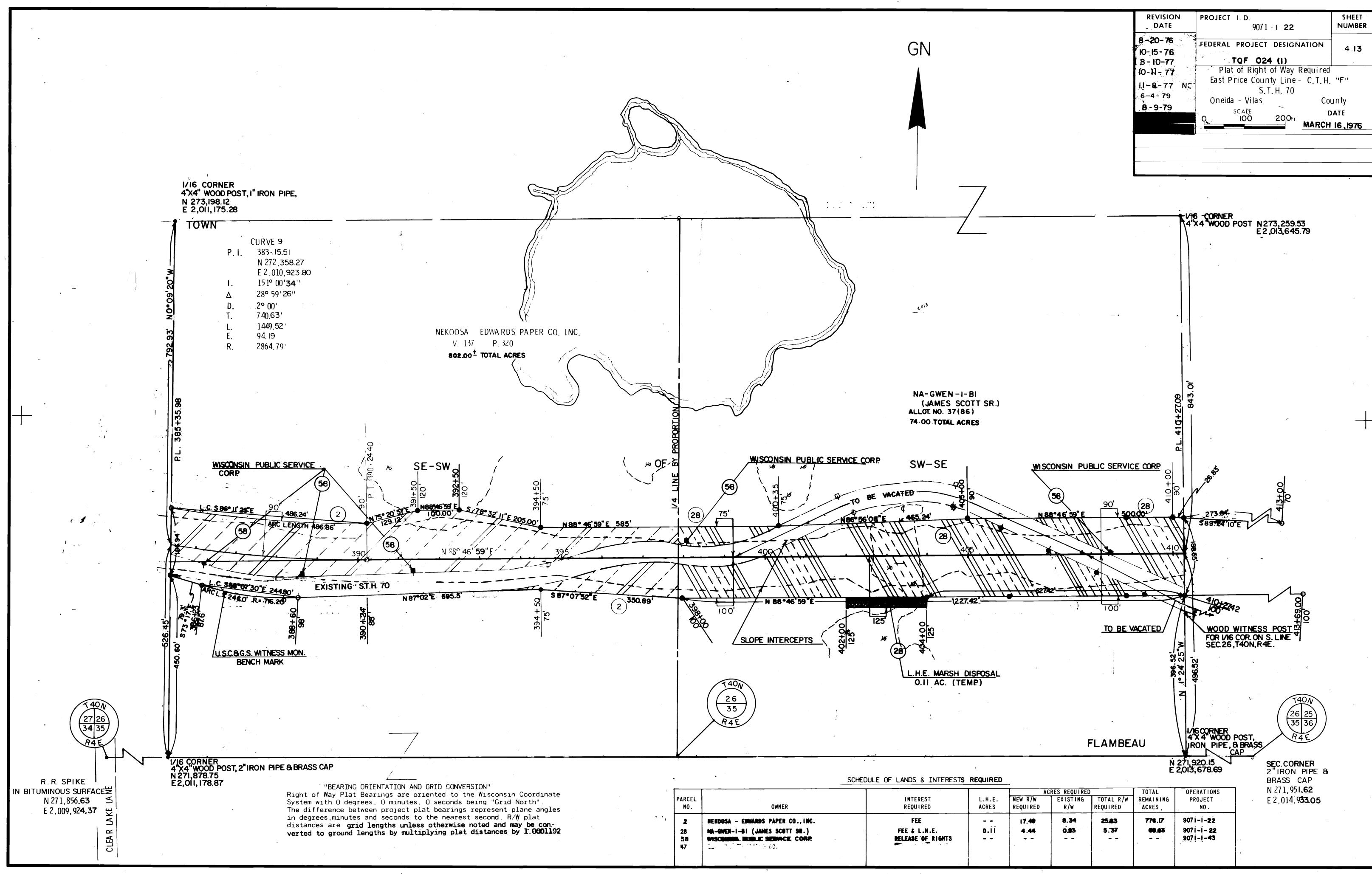


		ACRE	S REQUIRED	TOTAL	OPERATIONS	
INTEREST REQUIRED	L.H.E. ACRES	NEW R/W REQUIRED	EXISTING R/W	TOTAL R/W REQUIRE')	REMAINING ACRES	PROJECT NO.
FEE & L.H.E. FEE RELEASE OF RIGHTS SIGN RIGHTS	1.59 	10.91 4.71 	5.09 .95 	15.21 6.66 	401.96 73.34 	907 - -22 907 - -22 907 - -40 907 - -22

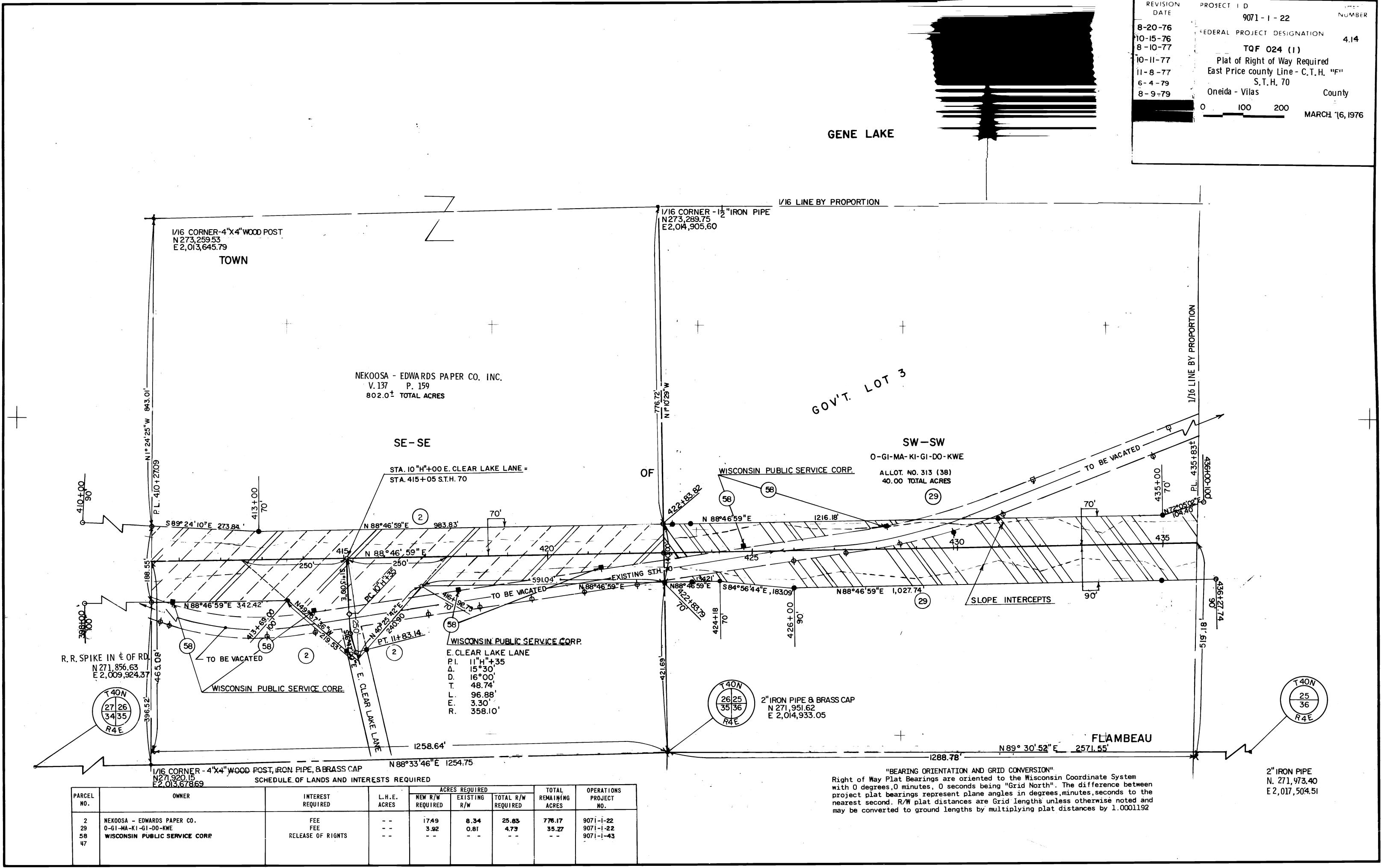


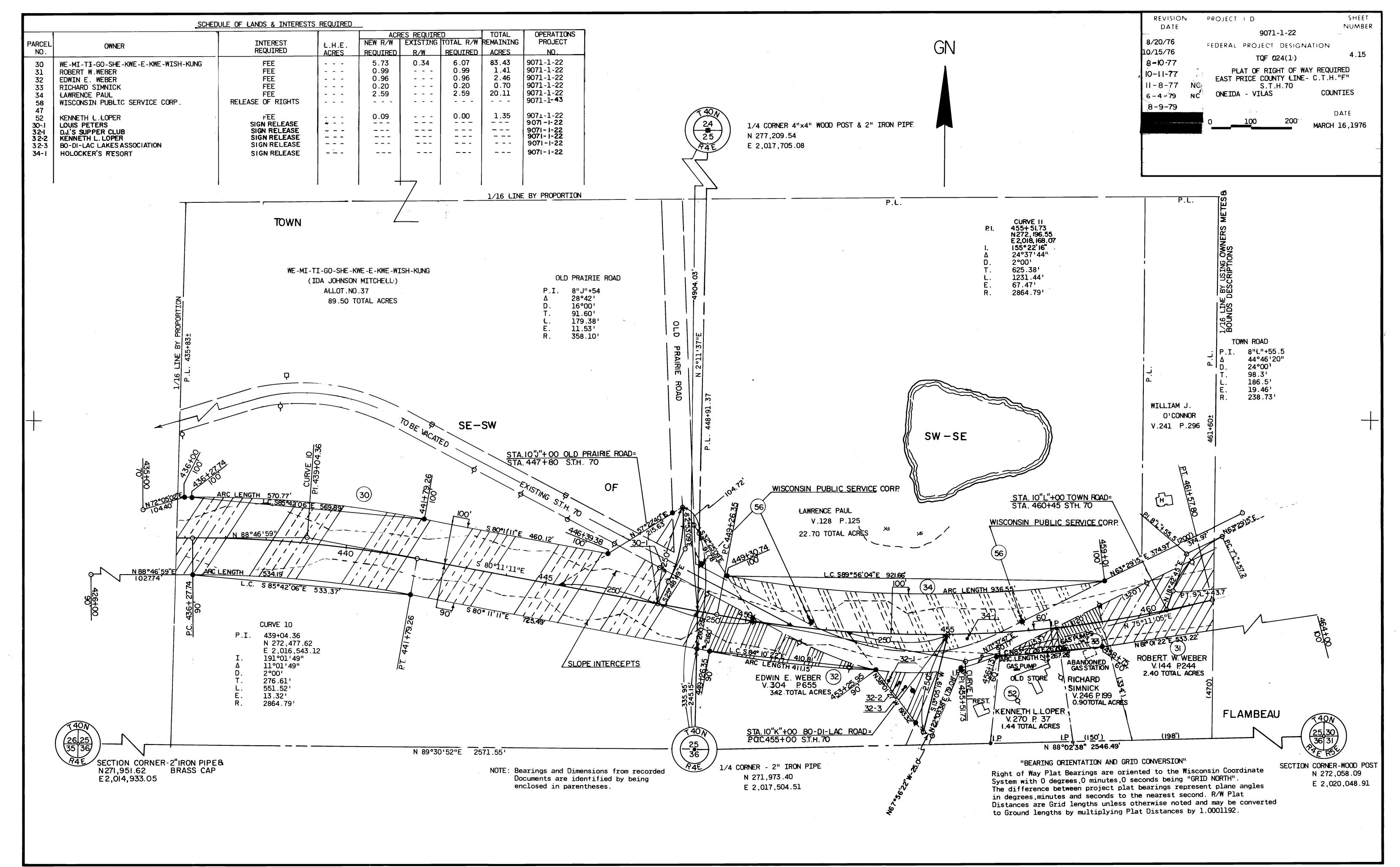
		ÁCRE	S REQUIRED	TOTAL	OPERATION	
51	L.H.E.	NEW R/W	EXISTING	TOTAL R/W	REMAINING	PROJECT
D	ACRES	REQUIRED	R/W	REQUIRED	ACRES	NO.
		3.22	k56	4.78	75.22	907 I - I - 22
		3.75	1.78	5.53	74.47	907 - 1 - 22
RIGHTS				– –	-'	9071-1-43
' 4					15. 1	
		1				
	-					



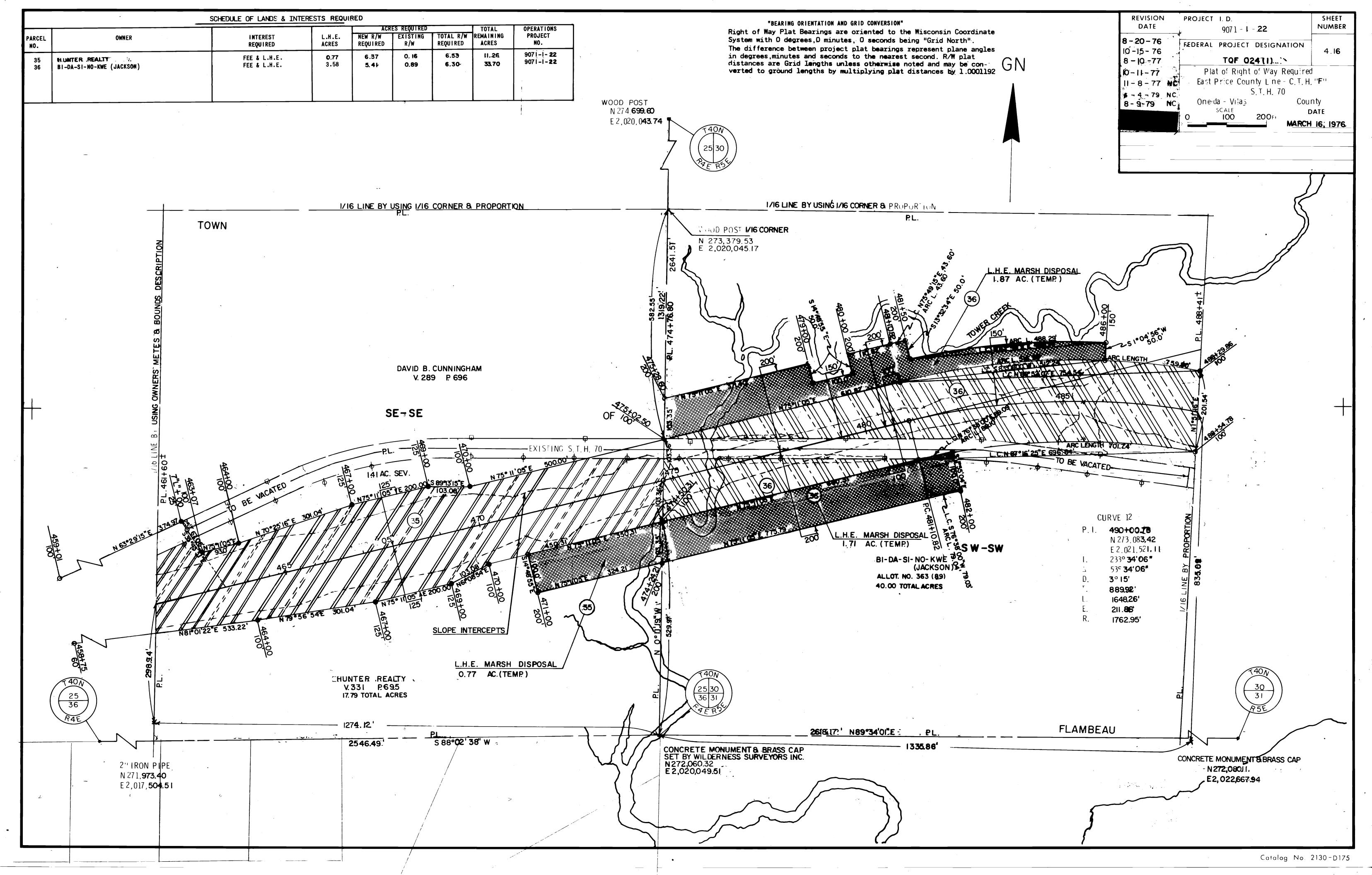


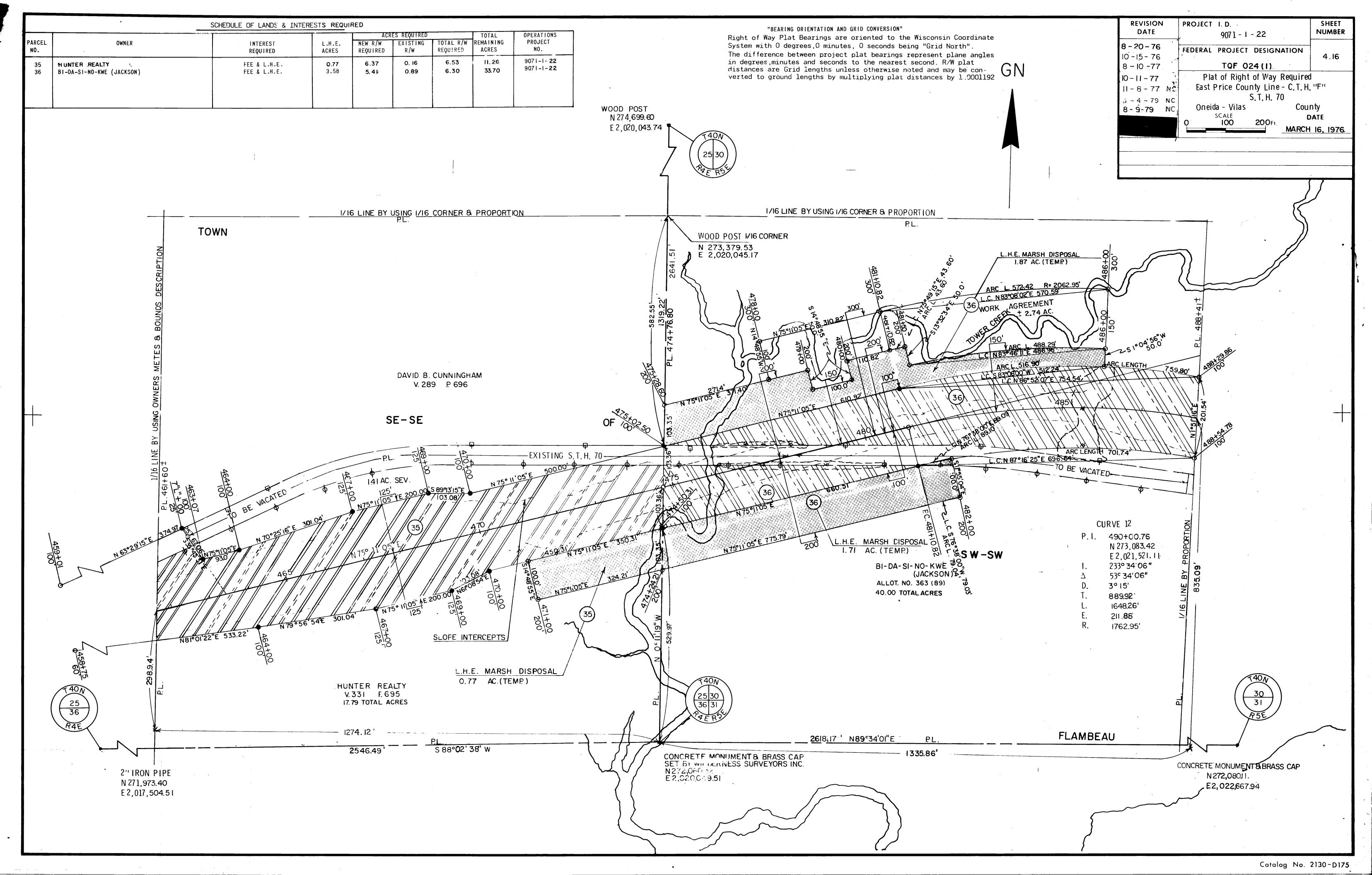
consin Coordinate "Grid North" sent plane angles	PARCEL NO.	OWNER	INTEREST REQUIRED	L.H.E. ACRES
"Grid North".	2 28 58 47	NEKOOSA - EDWARDS PAPER CO., INC. NA-OWEN-I-BI (JAMES SCOTT SR.) WISCOMMON. INTELIC SERVICE CORP.	FEE FEE & L.N.E. RELEASE OF RIGHTS	 9.ÌÌ
·				•

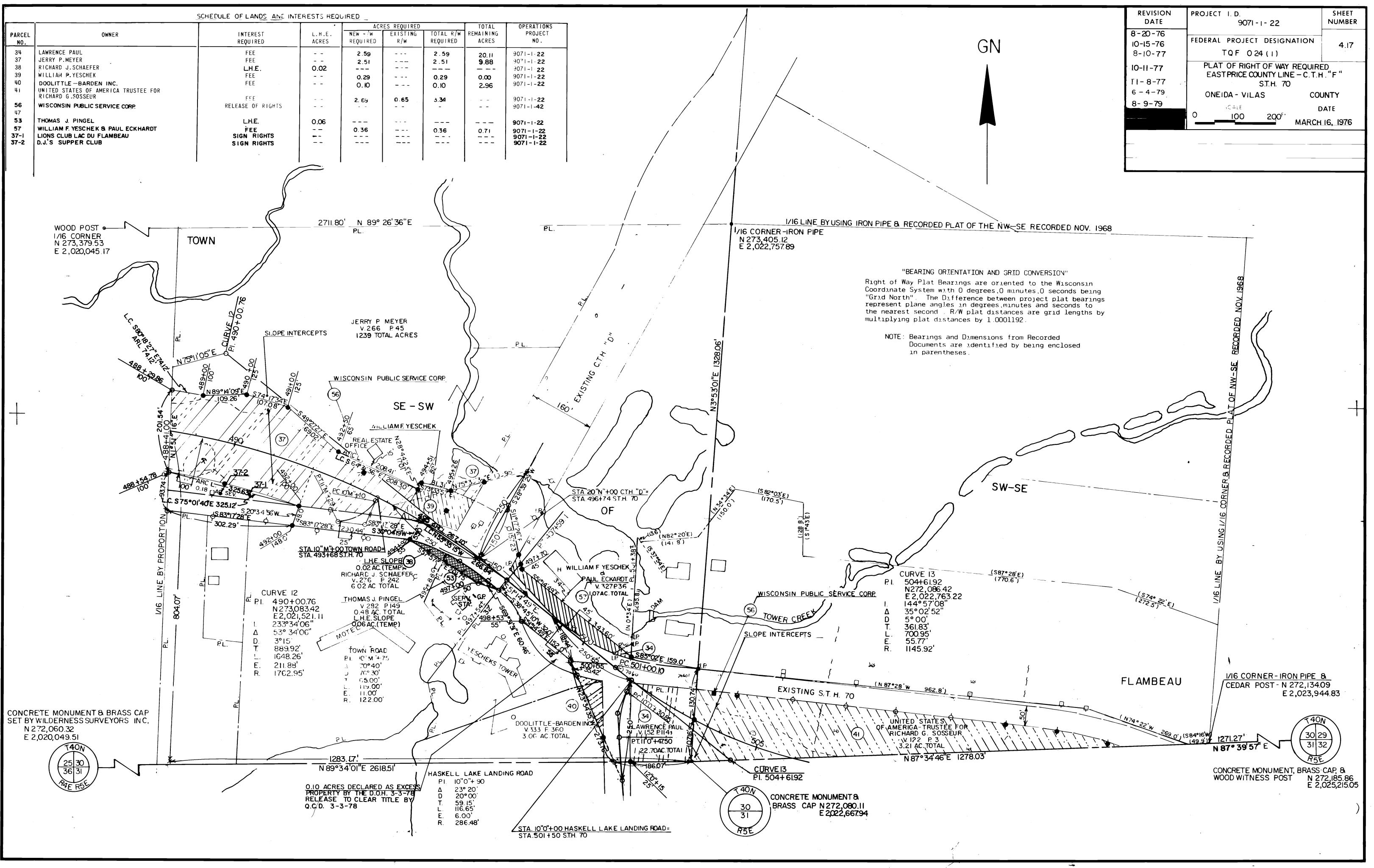


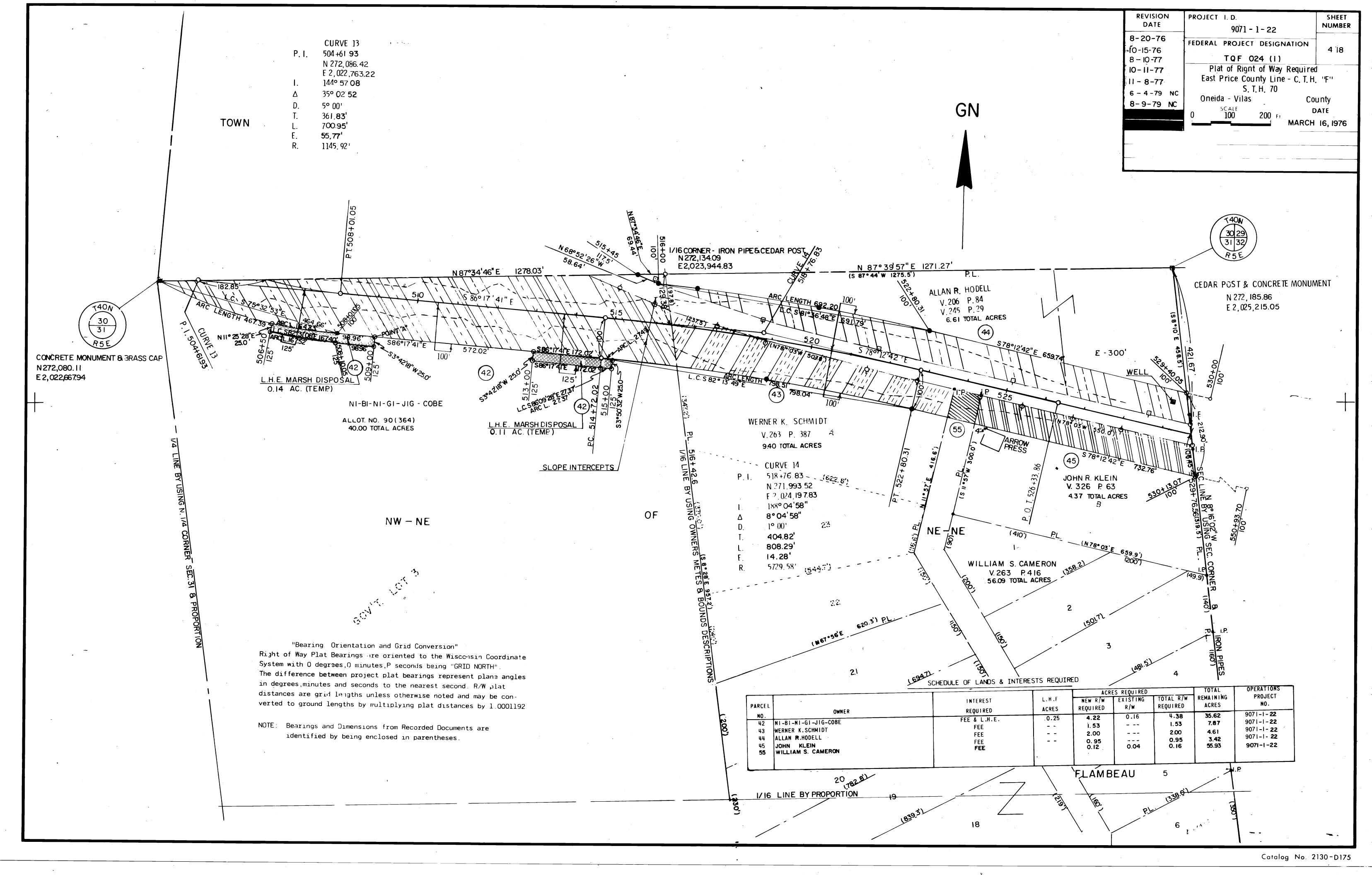


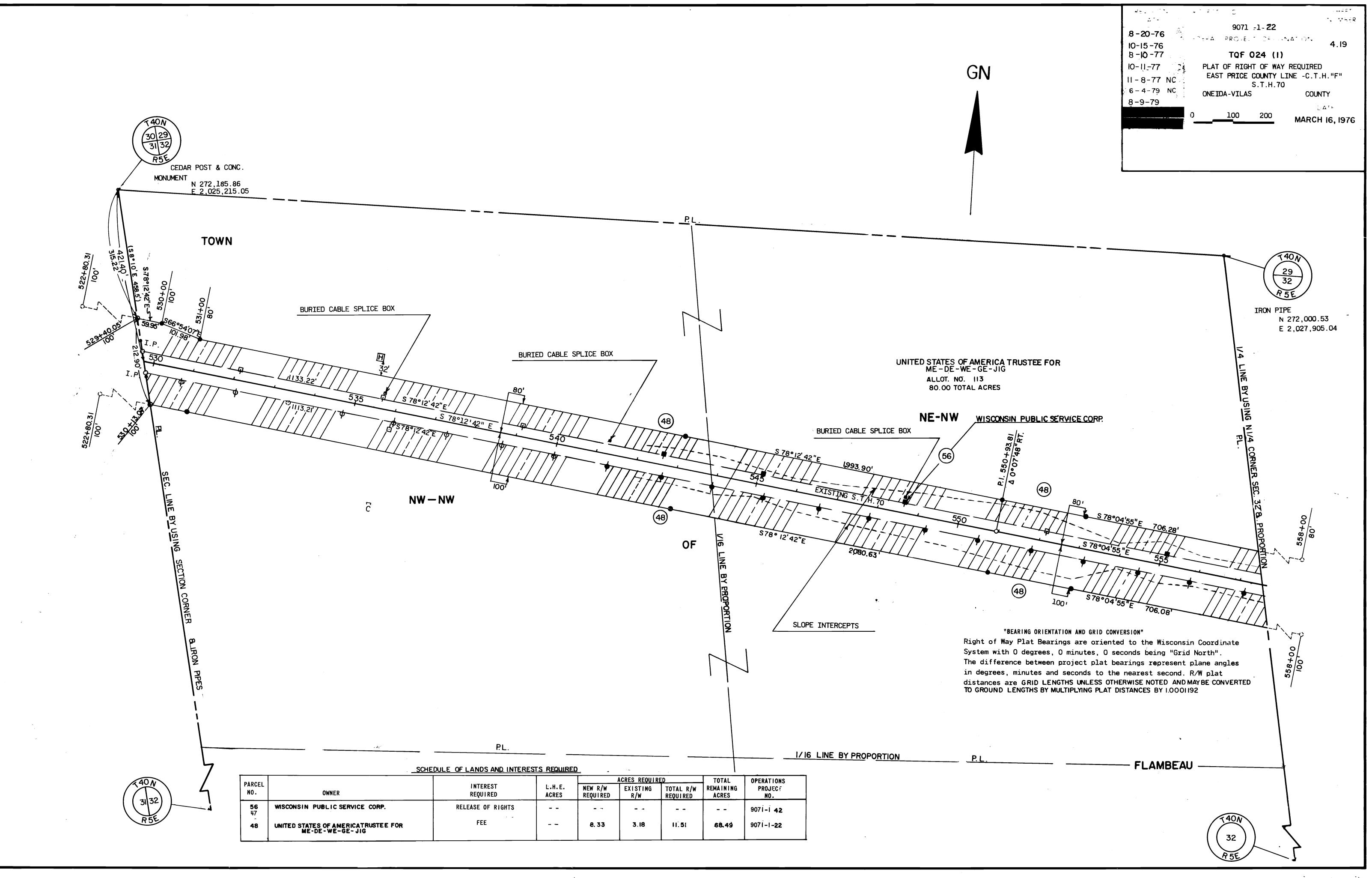
.

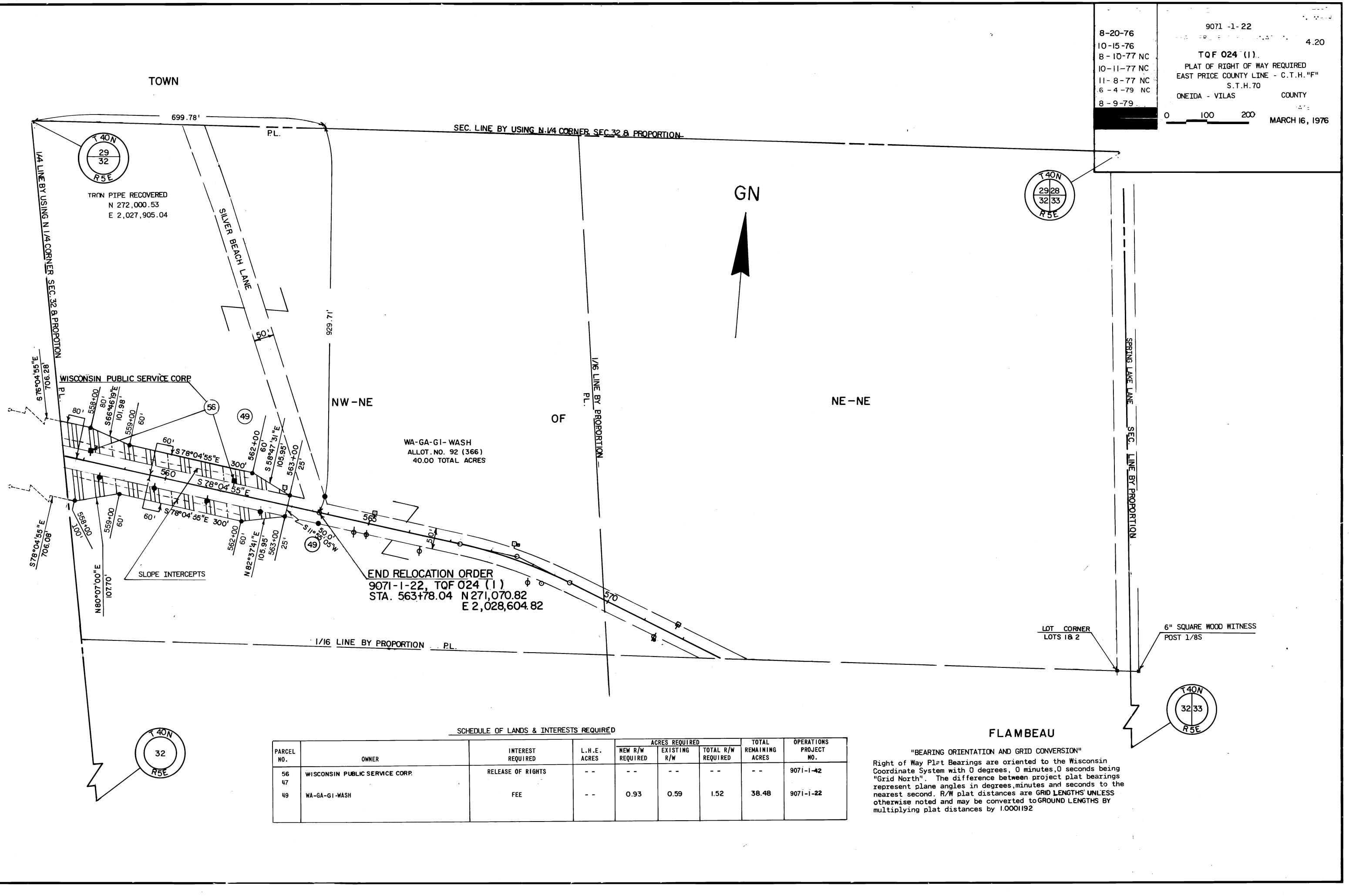












			ACRES REQUIRED			TOTAL	OPERATIONS	
	INTEREST REQUIRED	L.H.E. ACRES	NEW R/W REQUIRED	EXISTING R/W	TOTAL R/W REQUIRED	REMAINING ACRES	PROJECT NO.	
	RELEASE OF RIGHTS						9071-1-42	
•	FEE		0.93	0.59	1.52	38.48	907 - -22	